Hamlet Improvement Plan Town of Tuxedo



Orange County | New York

Date: May 18, 2023

Topics for discussion

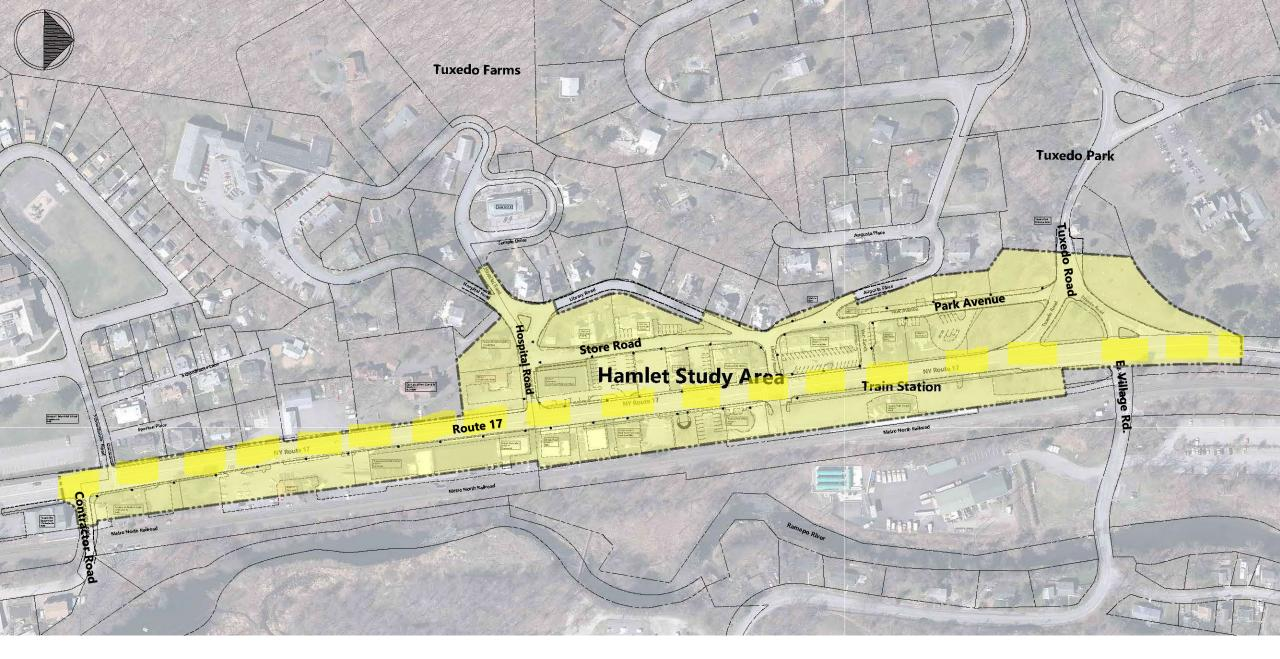
Study of Existing Conditions

Review of the existing-built condition of the eastern and western potions of the hamlet area to highlight features and areas for improvement.

Conceptual Improvement Recommendations

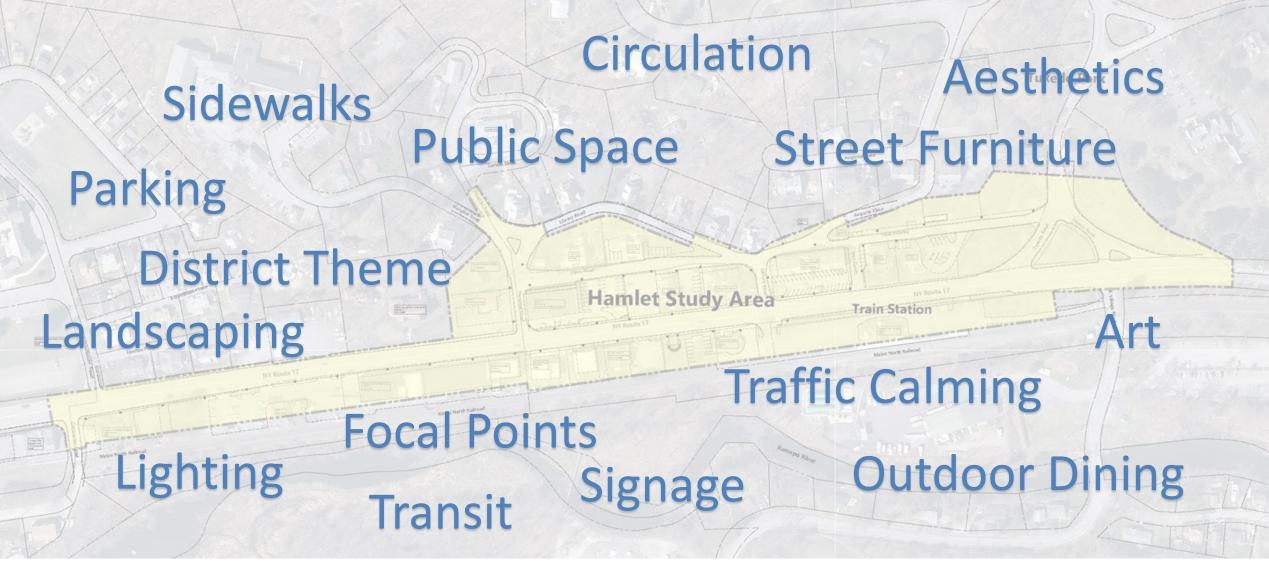
Recommendations to improve the function, vehicular and pedestrian circulation and aesthetic character of the Hamlet.

Offer ideas to enhance the theme of the hamlet district through signage, amenities, and related enhancements.



Hamlet Study Area





What makes a good downtown streetscape?

Study of Existing Conditions

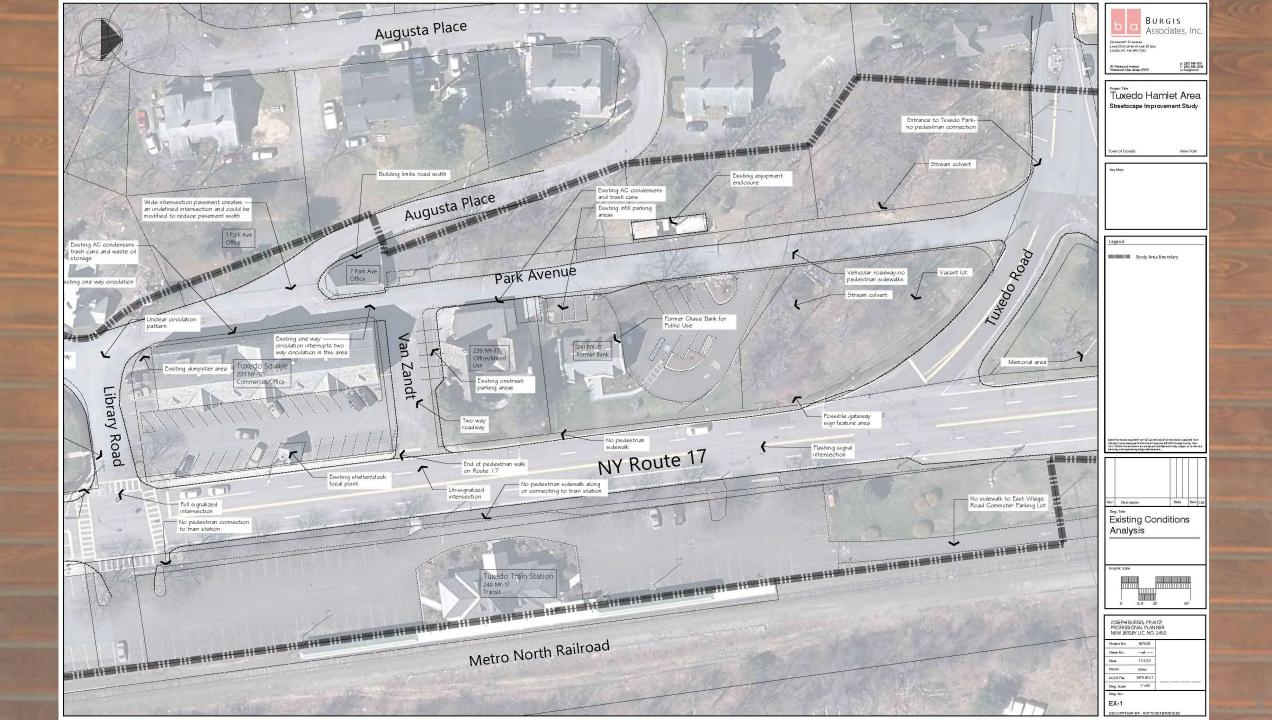




Image 1:Park Ave-view south existing conditions.



Image 4: Park Ave & Augusta Place- service area existing conditions.



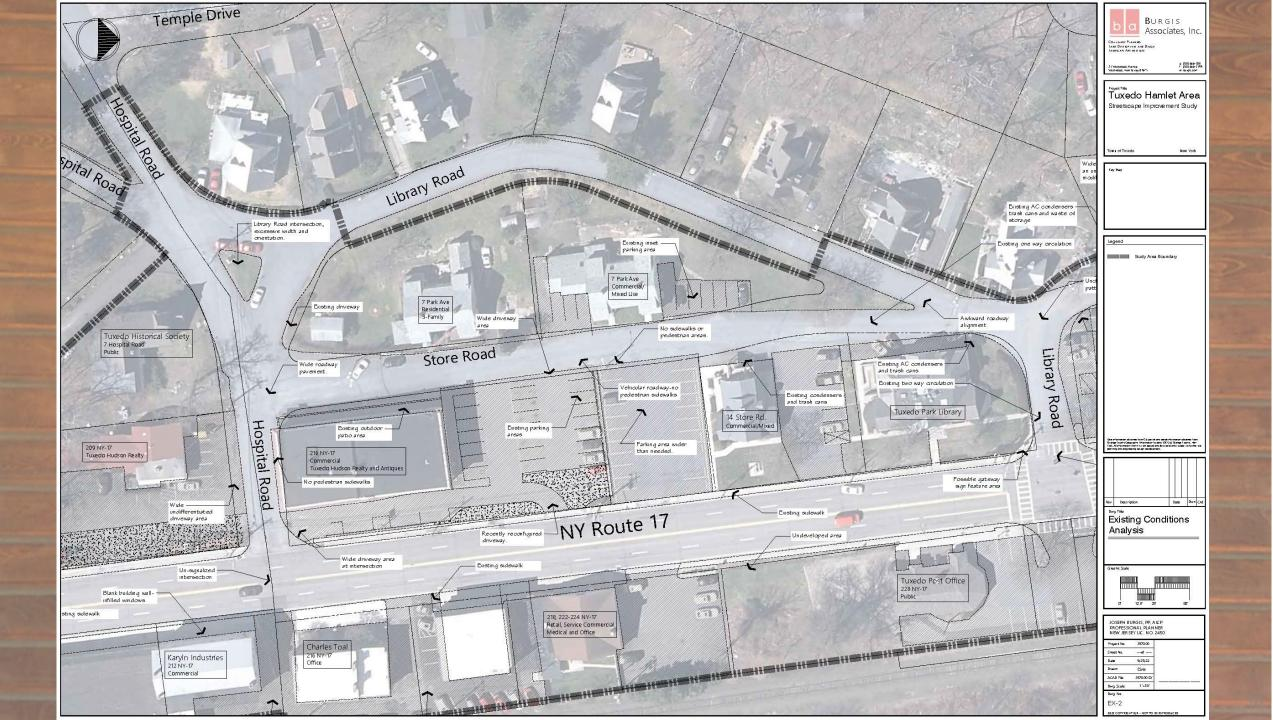




Image 7: Store Road-adjacent parking and service areas existing conditions.

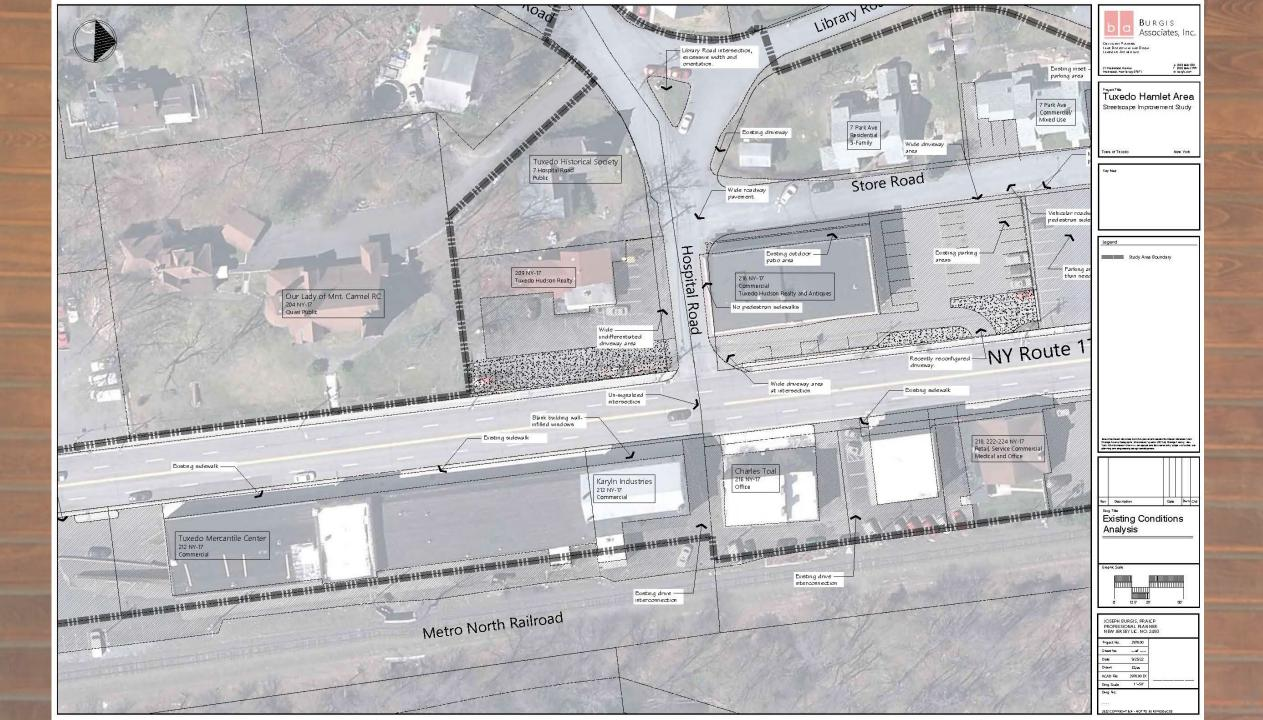




Image 12: Hospital Road intersection – adjacent driveway width existing conditions.



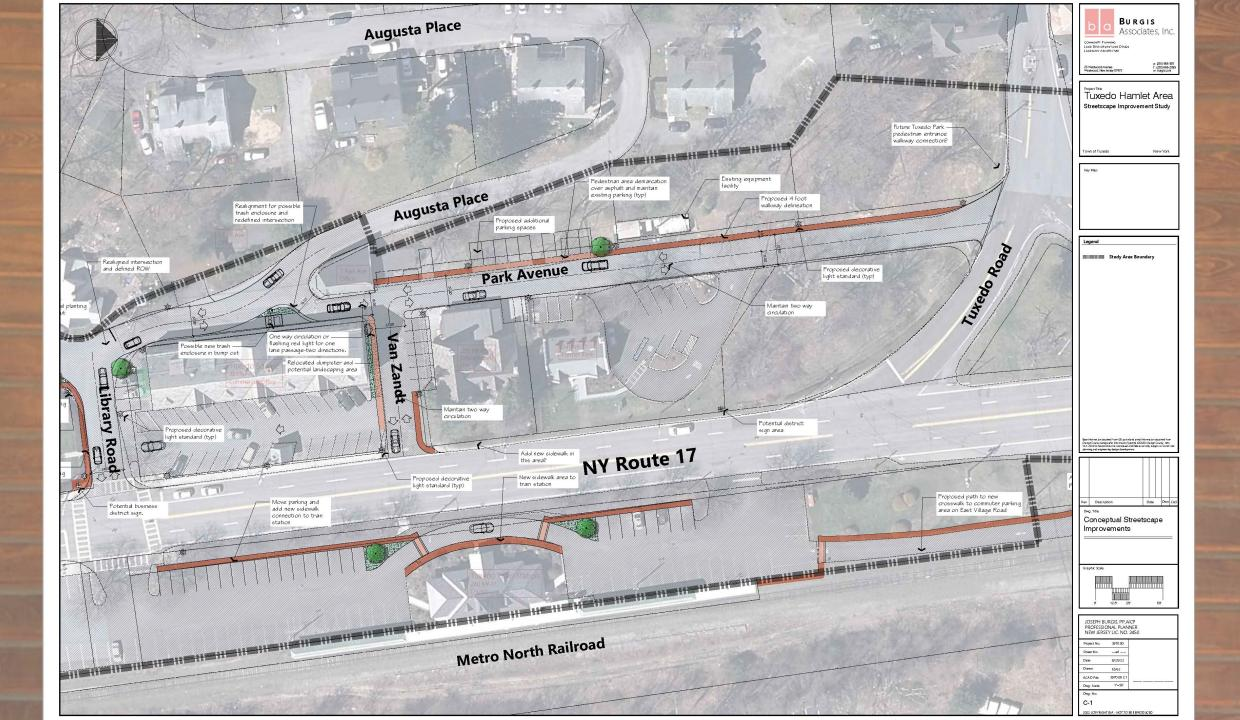


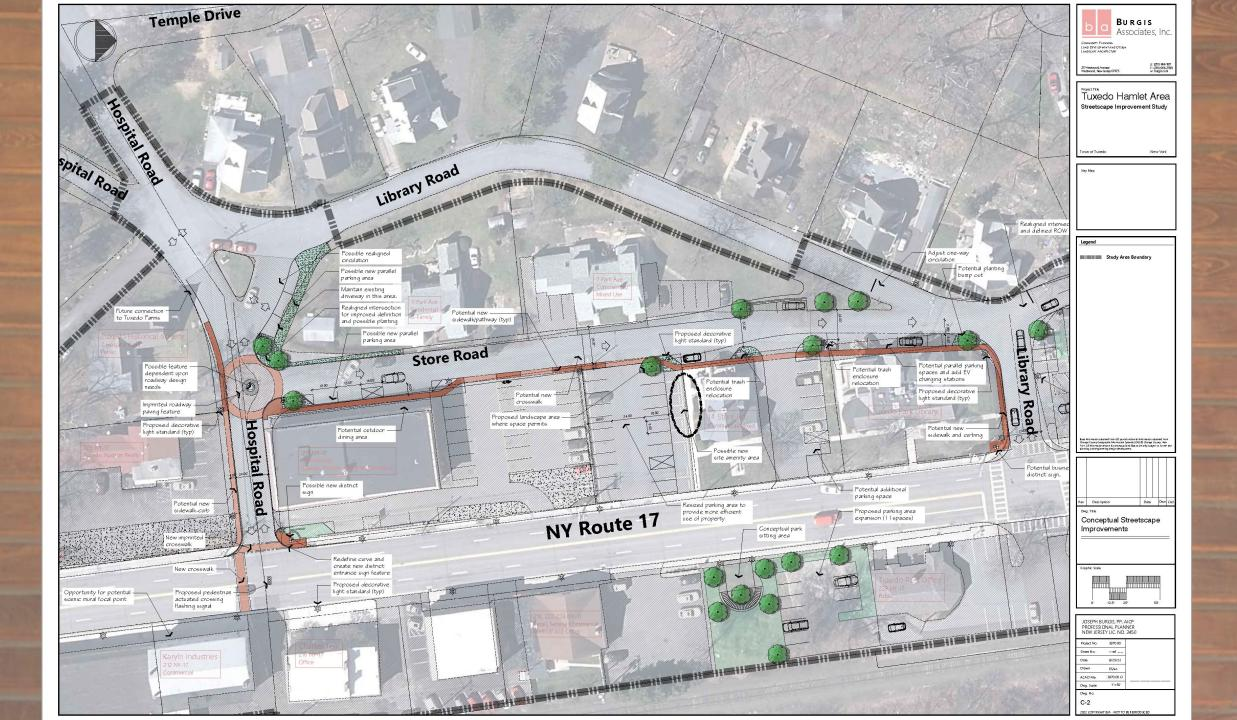
Image 18: Route 17 easterly side view south, sidewalk interrupted by driveway.

Conceptual Improvements



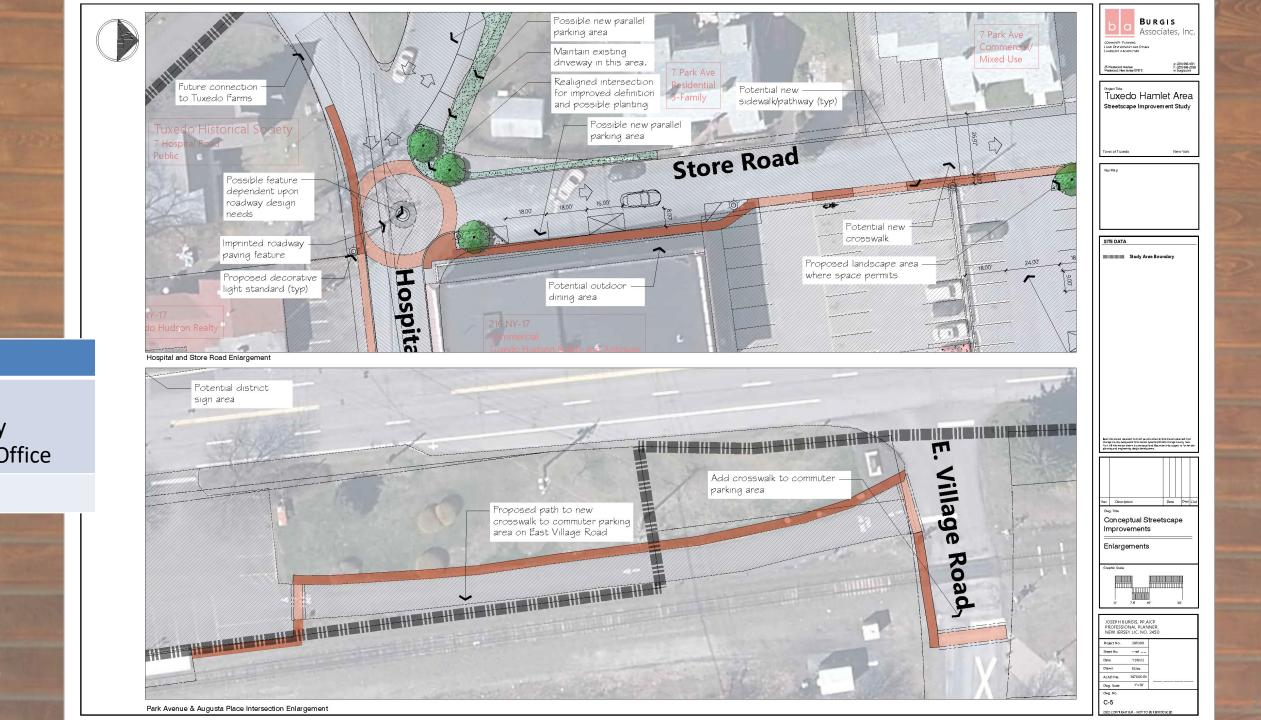












Conceptual Simulations



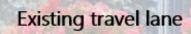
Figure 5: Park Avenue- existing conditions.



Figure 6: Park Avenue- simulation illustration of streetscape improvements.



Figure 1: Store Road- existing conditions



Proposed demarcated pedestrian walkway.

Proposed decorative light fixture

Proposed infill planting for screening.



Figure 2: Store Road- Simulation illustration of streetscape options.



Figure 3: Hospital Road- existing conditions. (Photo courtesy of Google Streetview)

Proposed imprinted roundabout to highlight Store Road intersection

Figure 4: Hospital Road- simulation of proposed concept. (Photo courtesy of Google Streetview)

四

Proposed demarcated pedestrian walkway

Proposed decorative light fixture

TUXEDO

HUDSON

2





Figure 7: Existing warehouse wall condition (Photo courtesy of Google Streetview)





Figure 8: Mural simulation #1-Town of Tuxedo historic image. (Photo courtesy of Google Streetview)



Figure 9: Mural simulation #2-image of regional interest-Harriman State Park. (Photo courtesy of Google Streetview)


HISTORICAL TUXEDO, N.Y.

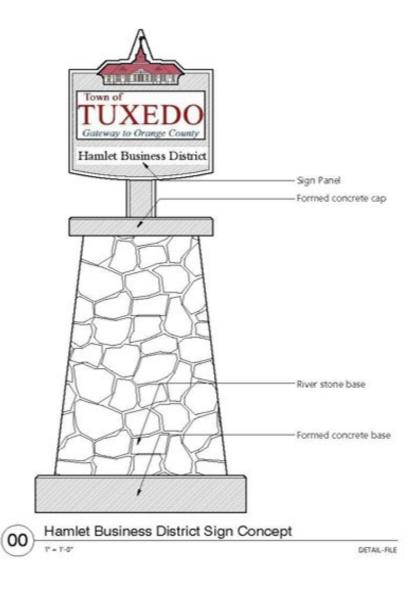
BEAUTIFICATION PROJECT • 1st STAGE



Conceptual Streetscape Details





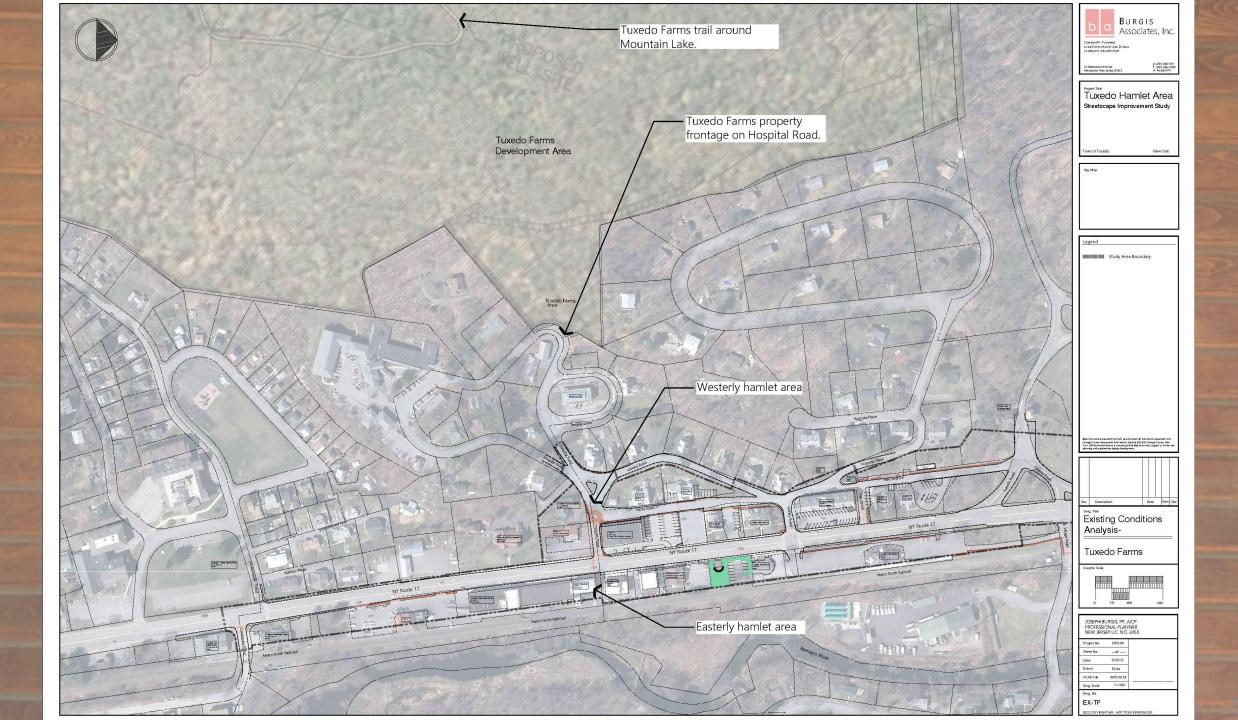




Tuxedo Farms

OMMON





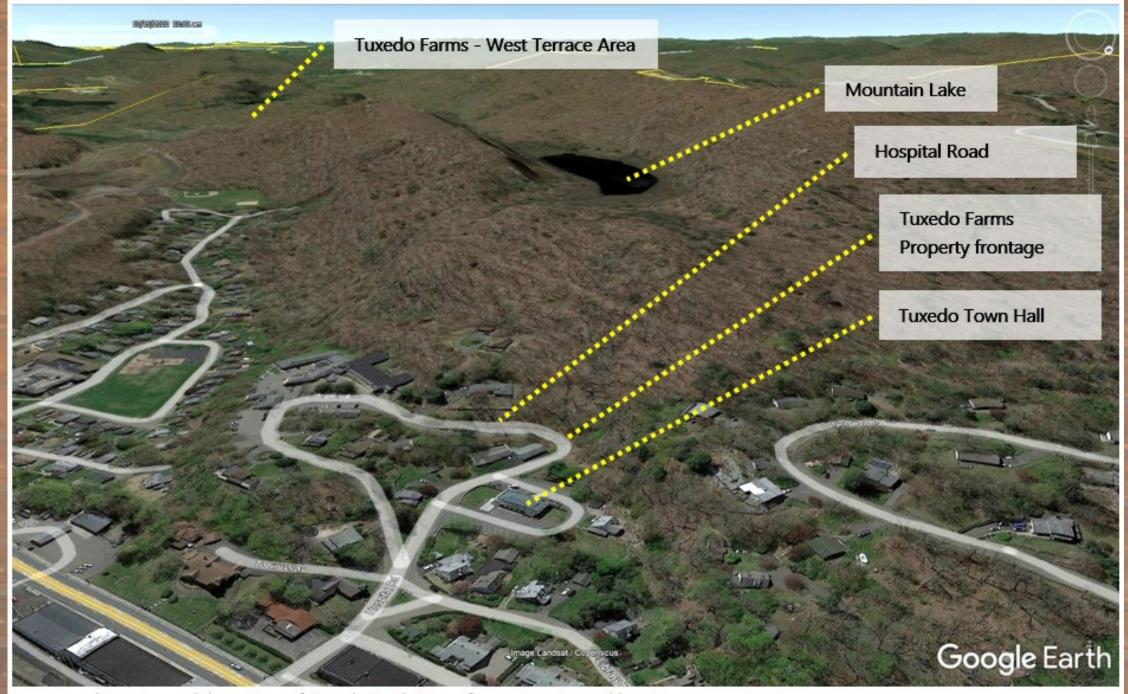


Image and terrain model courtesy of Google Earth Pro software-terrain and locations approximate

Hamlet Improvement Plan-DRAFT Town of Tuxedo



Orange County | New York

Thank you! Questions or recommendations?

ph: 201.666.1811

www.burgis.com

25 Westwood Avenue, Westwood NJ 07675